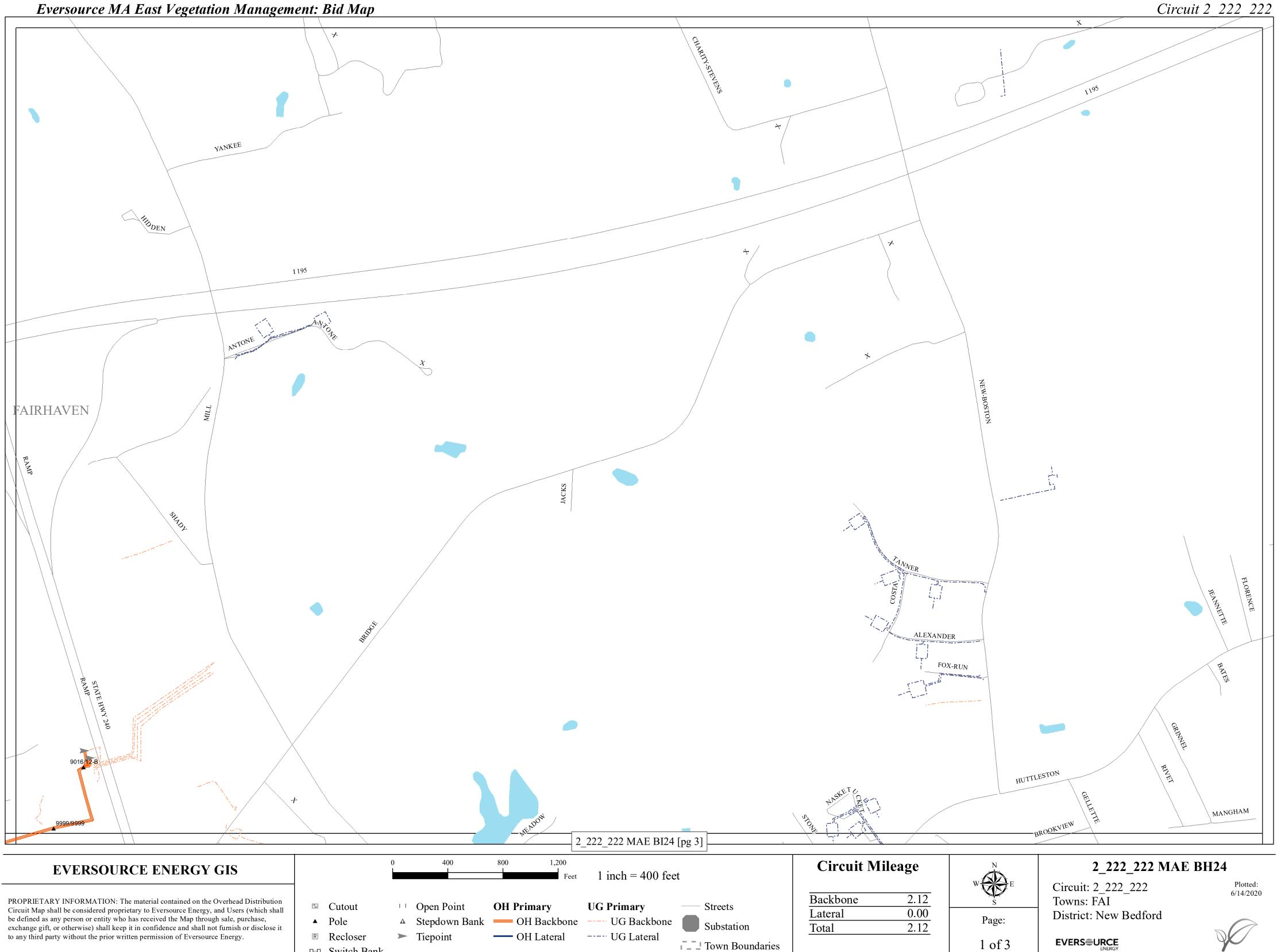
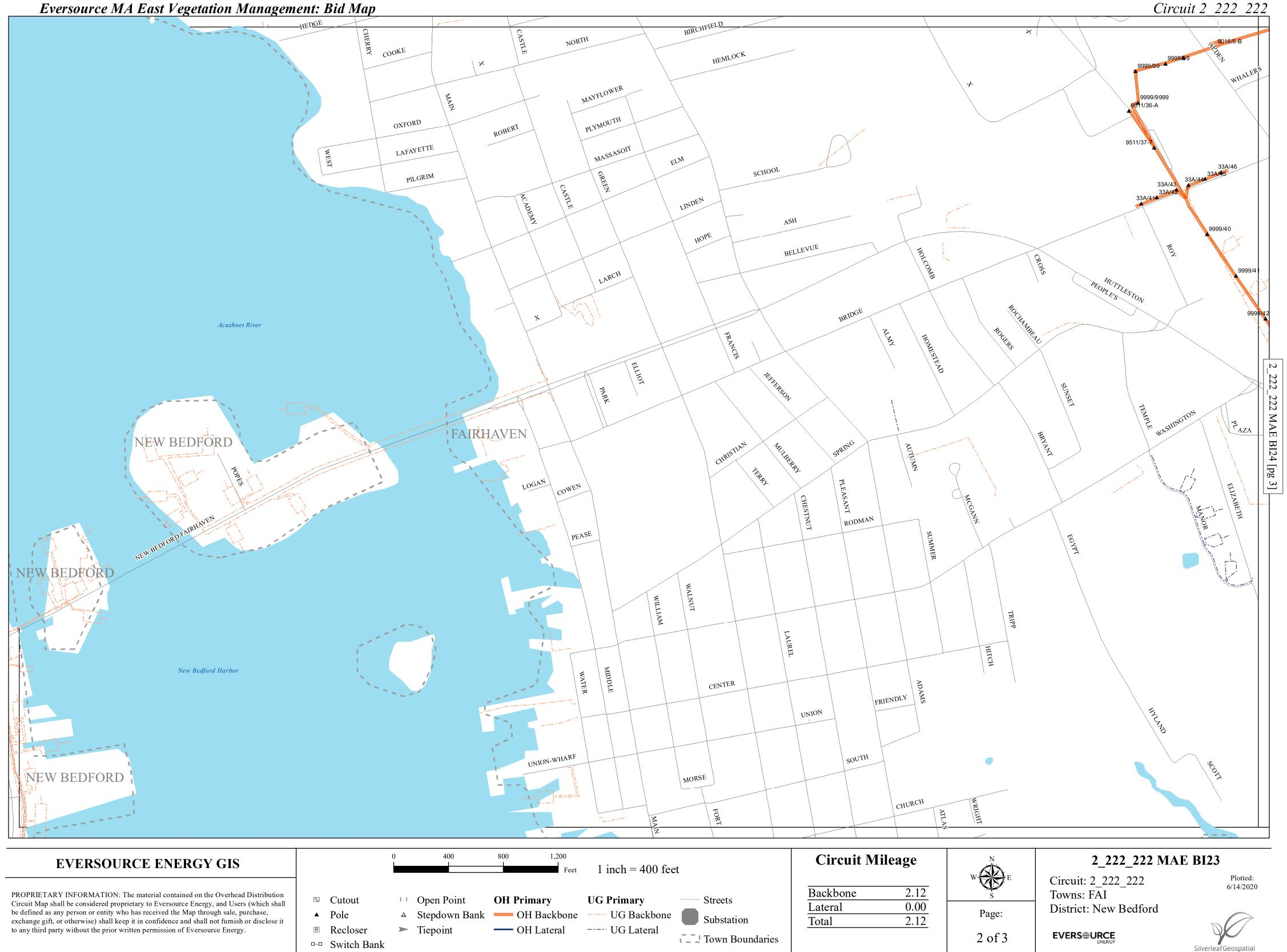
Eversource MA East Vegetation Management: Bid Map

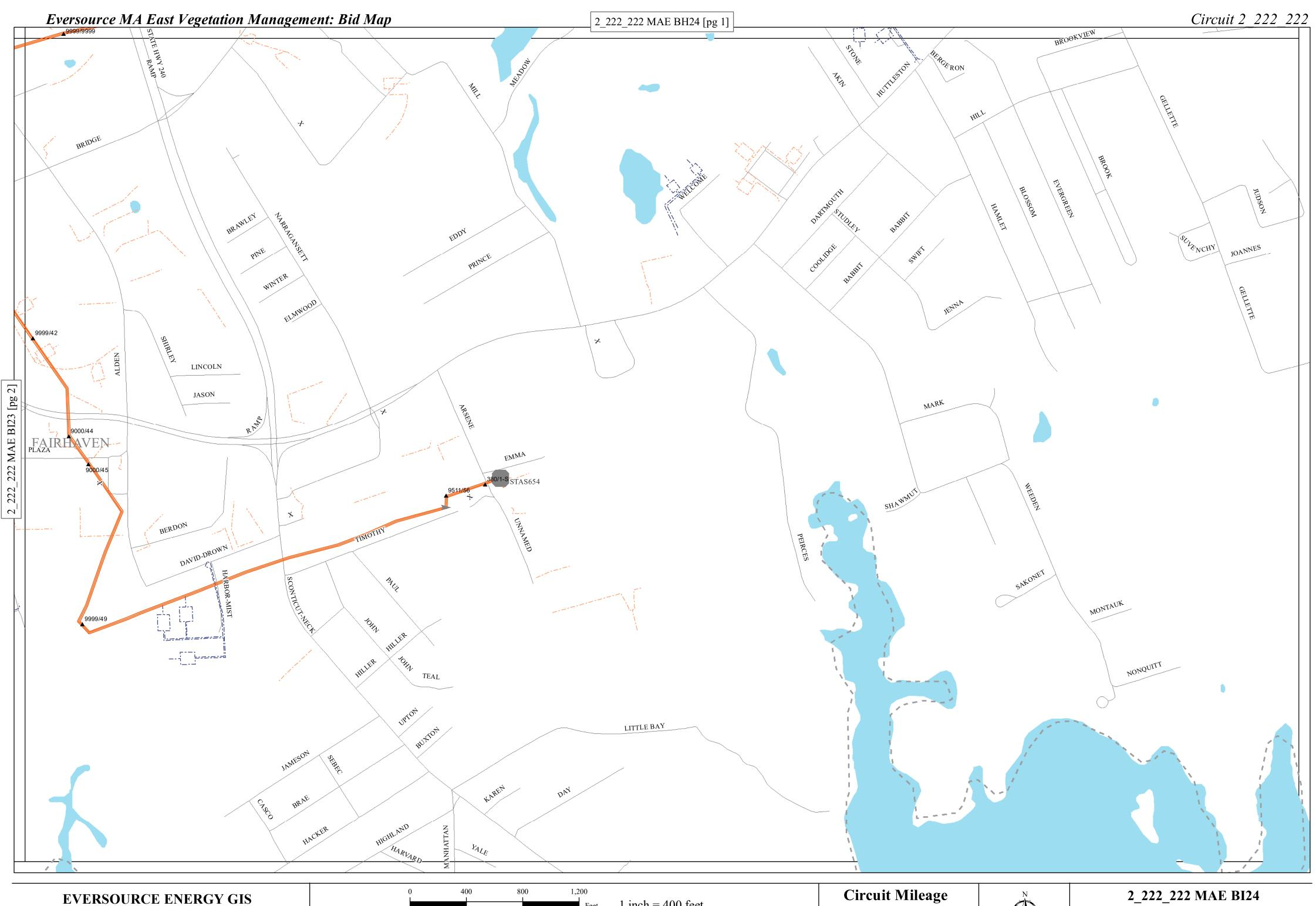
□-□ Switch Bank



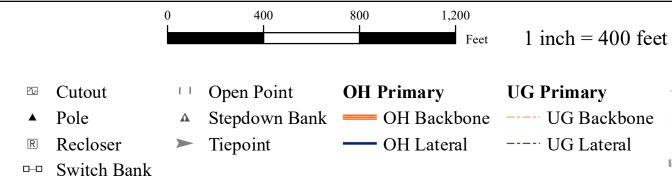
SilverleafGeospatia

Eversource MA East Vegetation Management: Bid Map






PROPRIETARY INFORMATION: The material contained on the Overhead Distribution Circuit Map shall be considered proprietary to Eversource Energy, and Users (which shall be defined as any person or entity who has received the Map through sale, purchase, exchange gift, or otherwise) shall keep it in confidence and shall not furnish or disclose it to any third party without the prior written permission of Eversource Energy.



## **Circuit Mileage** Backbone 2.12 Streets 0.00 Lateral Substation 2.12 Total Town Boundaries



3 of 3

Circuit: 2\_222\_222 Towns: FAI District: New Bedford

**EVERS** URCE

Plotted: 6/14/2020



SilverleafGeospatia