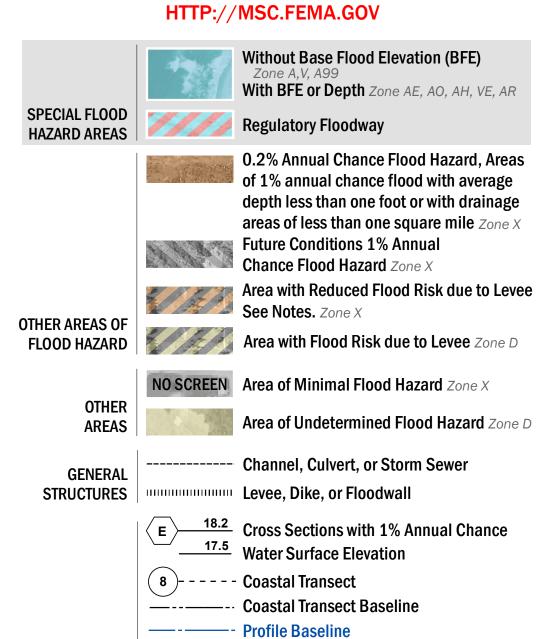


FLOOD HAZARD INFORMATION

SEE FIS REPORT FOR DETAILED LEGEND AND INDEX MAP FOR FIRM PANEL LAYOUT THE INFORMATION DEPICTED ON THIS MAP AND SUPPORTING **DOCUMENTATION ARE ALSO AVAILABLE IN DIGITAL FORMAT AT**



Hydrographic Feature

Jurisdiction Boundary

Base Flood Elevation Line (BFE)

Limit of Study

OTHER

FEATURES

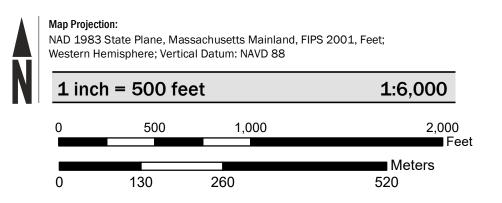
For information and questions about this Flood Insurance Rate Map (FIRM), available products associated with this FIRM, including historic versions, the current map date for each FIRM panel, how to order products, or the National Flood Insurance Program (NFIP) in general, please call the FEMA Map Information eXchange at 1-877-FEMA-MAP (1-877-336-2627) or visit the FEMA Flood Map Service Center website at http://msc.fema.gov. Available products may include previously issued Letters of Map Change, a Flood Insurance Study Report, and/or digital versions of this map. Many of these products can be ordered or obtained directly from the website.

Communities annexing land on adjacent FIRM panels must obtain a current copy of the adjacent panel as well as the current FIRM Index. These may be ordered directly from the Flood Map Service Center at the number listed above. For community and countywide map dates refer to the Flood Insurance Study report for this jurisdiction.

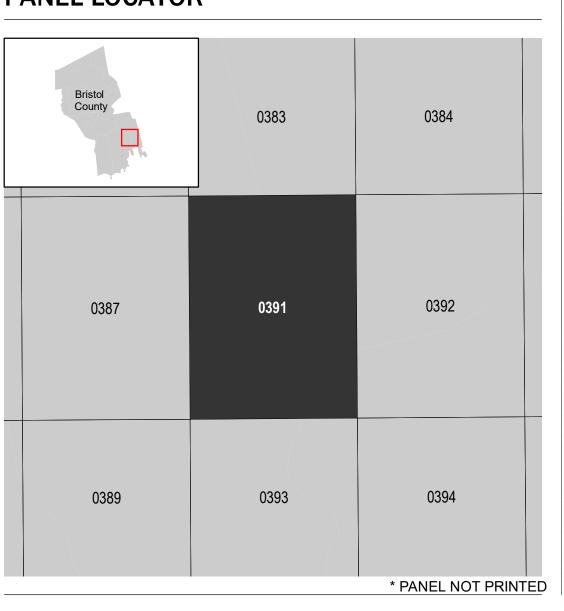
To determine if flood insurance is available in this community, contact your Insurance agent or call the National Flood Insurance Program at 1-800-638-6620.

Base map information shown on the FIRM uses 2013 or 2014 imagery provided by the U.S. Geological Survey at a resolution of 0.3 meter and 2016 transportation data provided by the U.S. Census Bureau, with all other vector data unchanged from the previous FIRM.

ACCREDITED LEVEE: Check with your local community to obtain more information, such as the estimated level of protection provided (which may exceed the 1-percent-annual-chance level) and Emergency Action Plan, on the levee system(s) shown as providing protection for areas on this panel. To mitigate flood risk in residual risk areas, property owners and residents are encouraged to consider flood insurance and floodproofing or other protective measures. For more information on flood insurance, interested parties should visit http://www.fema.gov/national-flood-insurance-program.



PANEL LOCATOR



NATIONAL FLOOD INSURANCE PROGRAM

BRISTOL COUNTY, MASSACHUSETTS (ALL JURISDICTIONS)

391 of 550 PANEL

FLOOD INSURANCE RATE MAP

Program

National Flood Insurance

FEMA



el Contains:		
IMUNITY	NUMBER	PANEL
HNET, TOWN OF	250048	0391
HAVEN, TOWN OF	250054	0391

COMMUNITY	NUMBER	PANEL	SUFFIX
CUSHNET, TOWN OF	250048	0391	Н
AIRHAVEN, TOWN OF	250054	0391	Н
EW BEDFORD, CITY OF	255216	0391	Н

PRELIMINARY 04/18/2018

> **VERSION NUMBER** 2.3.3.5 **MAP NUMBER** 25005C0391H **MAP REVISED**